
#### 2019 SCHEDULE AND RATES





## Middle Fork of the Salmon

#### **5 & 6 DAYS = JUNE-SEPTEMBER**

Idaho's most famous mountain, wilderness, and whitewater river. Challenging rapids, crystal clear water, Native American cultural sites, pioneer history, "blue ribbon" dry fly fishing for wild Westslope cutthroat trout, natural hot springs. National Wild and Scenic River inside the vast Frank Church — River of No Return Wilderness. Headquarters: Stanley, ID.





DATES	LENGTH	<b>ADULT</b>	YOUTH
June 4-8*	5 days/4 nights	\$2145	\$2035
June 13-18**	6 days/5 nights	\$2560	\$2450
June 22-27	6 days/5 nights	\$2560	\$2450
June 30-July 5	6 days/5 nights	\$2560	\$2450
July 8-13	6 days/5 nights	\$2560	\$2450
July 16-21	6 days/5 nights	\$2560	\$2450
July 24-29	6 days/5 nights	\$2560	\$2450
Aug. 1-6	6 days/5 nights	\$2560	\$2450
Aug. 9-14	6 days/5 nights	\$2560	\$2450
Aug. 17-22	6 days/5 nights	\$2560	\$2450
Aug. 25-29	5 days/4 nights	\$2145	\$2035
Sept. 2-7***	6 days/5 nights	\$2560	\$2450
Sept. 11-16	6 days/5 nights	\$2560	\$2450
Sept. 20-25+	6 days/5 nights	\$2560	\$2450

Fishing Boats (2 fishermen/boat and guide): \$3460/person (6 days), \$2945/person (5 days)

Deposits to Confirm: \$700/person (6 days), \$550/person (5 days)

Recreation Enhancement Act Fee requires collection of \$4/day/person. This fee will be added to your trip cost.

Flight cost from Stanley to the river is approximately \$125/person when required by road, water, and weather conditions.

- \*High Water Special
- \*\*Hotsprings/Hiker Special
- \*\*\*Annual Jazz Trip
- +Available for groups interested in fishing and bird hunting ("Cast & Blast")











Middle Fork of the Salmon

# WILD & SCENIC MIDDLE FORK of the SALMON

SALMON-CHALLIS NATIONAL FOREST

FRANK CHURCH
RIVER OF NO RETURN
WILDERNESS

Marble Creek 7 8 4 5 6 MILES Indian Creek Ski Jump (II-IV) Marble Creek (III) **Thomas** Pungo (II) Creek Airfield Marble Hood Creek Indian Creek Airfield & Launch Site -**Hot Springs Pistol Creek** Little Soldier Lake Creek (III-IV) - Pistol Creek (IV) 20 Dolly Lake 🔺 Pistol Creek Jackass (III) **Big Snag** SunFlower Sheepeater **Hot Springs** Hot Springs Powerhouse (IV) Artillery (III) Trail Hot Springs Velvet Falls (III-IV+)~ Chutes (III-IV) Big Bend Ramshorn (III)

Pinball (II-III)

RIVER MILE 0

Doers Rock (III)

**BOUNDARY CREEK PUT-IN** 

Sulphur Creek

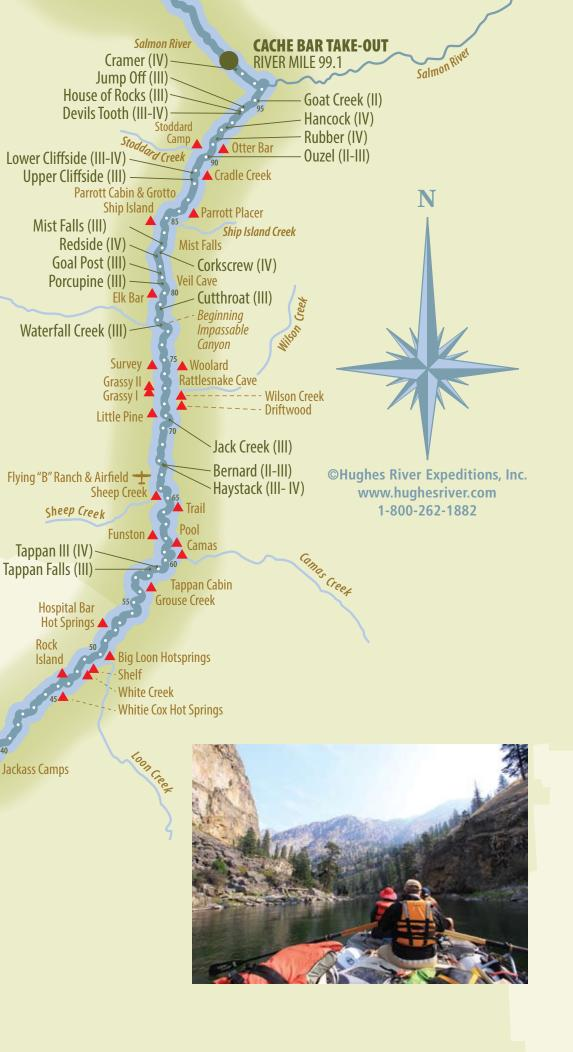
Big Creek

Hells Half Mile (IV)

- Murph's Hole (II-IV) - First Bend (III)

↑ River Flow

Sulphur Slide (III-III+)





## Salmon River Canyons

#### 4 & 5 DAYS = JULY-SEPTEMBER

Roller coaster rapids, perfect swimming water, wonderful canyonlands. The Salmon – River of No Return – drifts through quiet pools and surges into churning whitewater. Camping on exotic pure white sand beaches is unforgettable. Baja in Idaho! Largest undammed river in the continental United States. Headquarters: Lewiston, ID.

DATES	LENGTH	<b>ADULT</b>	YOUTH
July 7-11	5 days	\$1,920	\$1,745
July 16-20	5 days	\$1,920	\$1,745
July 23-27	5 days	\$1,920	\$1,745
August 2-6	5 days	\$1,920	\$1,745
August 9-13	5 days	\$1,920	\$1,745
August 17-21	5 days	\$1,920	\$1,745
August 25-29	5 days	\$1,920	\$1,745
September 2-7	5 days	\$1,920	\$1,745
September 11-15	5 days	\$1,920	\$1,745
September 20-24	+ 5 days	\$1,920	\$1,745
September 27- Oc	t. 1 + 5 days	\$1,920	\$1,745

Groups can book 4 days/3 nights @\$1600/adult; \$1455/youth. Check with Hughes RE Office for 4 day trip opportunities.

Deposits to Confirm: \$550/person (5 days), \$450/person (4 days).

Fall Fishing and Chukar Hunting trips available in late September at \$2750/person. Check with Hughes Office for dates.

Trip cost "includes" chartered jet boat at the end of the trip from below Confluence of Salmon and Snake Rivers to Hells Gate Marina in Lewiston, ID.









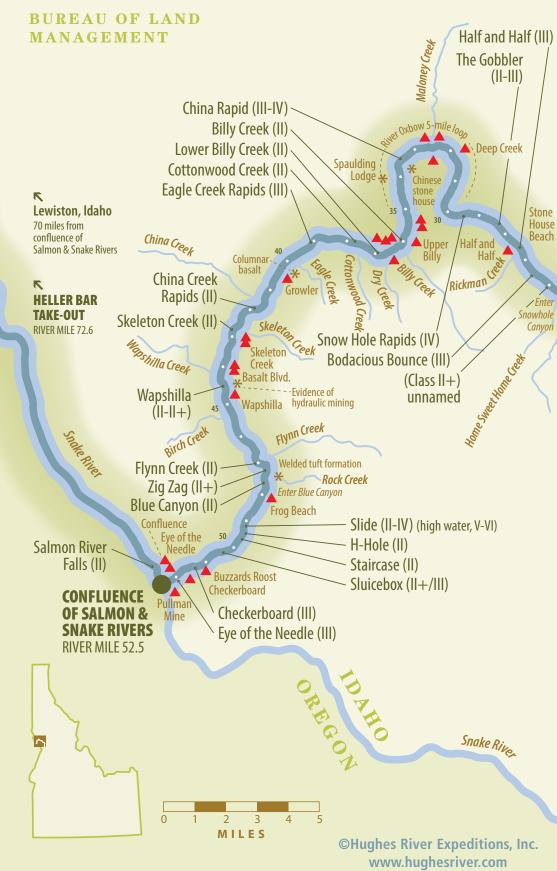


Salmon River Canyons

## SALMON RIVER CANY

LOWER SALMON RIVER

COTTONWOOD FIELD OFFICE



1-800-262-1882

#### ONS Harms Hole (II) Lower Bunghole (II-III) Bunghole (II-III) Pipeline (II) Cliff Rapid (II) Cougar Canyon (II) Packers Creek (II) **Packers** Round Whitehouse Spring Pipeline Killer Goat, Chinese stone houses **Dem Bones** ∠ Packers Creek **Osprey** Lorna's Beach Rice Creek (II) Lone Pine (II) Enter Cougar Canyon Rock Creek (II) Lorna's Lulu (II) Pine Bar (III-III+) Mahona (reek Wickiup Demons Drop (III) Wikiup Creek Lower Wright-Way (II) Cooper's Ferry Nez Perce Historic Site Wright-Way Pine Bar Launch Site Rice Creek Bridge Drop (III) Miller -Green **Upper Lone Pine** The Maze (II) Canyon (II) & Lower Lone Pine Creek **Lower Demon** Demon **Green Canyon Camp** \* Pictographs Enter Green Canyon Wildcat Cree Toad's Beach McCulley **Big Foot** Island (II) to Creek Sourds Gulch Rollercoaster (II) -**HAMMER CREEK LAUNCH SITE RIVER MILE 0** SALMON RIVER River Flow 1

## Selway River

#### 5 DAYS - JUNE TO JULY

One of the "Original Eight" National Wild & Scenic Rivers. The trip is inside the incredible Selway-Bitterroot Wilderness. Class IV whitewater, timbered canyons, catch & release fly fishing for wild Westslope cutthroat trout, hiking, and spectacular camps. Headquarters: Missoula, MT.

Group Size: 16 people including guides. June 18 and July 25 launches – 10 guests/6 crew June 26 and July 14 launches – 11 guests/5 crew

DATES	LENGTH	ADULT/YOUTH
June 18-22	5 Days	\$2475
June 26-30	5 Days	\$2475
July 14-18	5 Days	\$2475
July 25-29	5 Days	\$2475

Deposit to Confirm: \$750/person















### WILD & SCENIC SELWAY RIVER

NEZ PERCE-CLEARWATER NATIONAL FORESTS Double Drop (IV+) BITTERROOT Grizzly Saddle (IV) NATIONAL FOREST Ladle (IV+) Little Niagra (IV) SELWAY-BITTERROOT Puzzle Creek (III-IV) WILDERNESS No Slouch (III) Halfway (II) Miranda Jane (III) Tango (II) Three Links (III) Pinchot (II) Dry Bar **Pinchot Camp** Jims Creek (III-IV) Tango Meeker (III) RACE CREEK Bar Osprey (III) 40 Renshaw (II) TAKE-OUT Wolf Creek (IV+) RIVER MILE 47.5 Cascade (II) Jims Creek Race Creek **Elwoods Bar** Campground Cupboard (III) Hidden Creek (II) Lowell, 10 Teepee Creek (II) Meadow Creek **©Hughes River Expeditions, Inc.** www.hughesriver.com 1-800-262-1882







#### We've moved!

Hughes River Expeditions, Inc. P.O. Box 218 Lolo, MT 59847-0218 info@hughesriver.com

Call us at 800-262-1882 or visit www.hughesriver.com for complete trip and reservations information.

#### 2019 Annual Jazz Trip

Middle Fork of the Salmon. September 2-7, 2019 (6 days/5 nights).

#### **Deposits to Confirm Reservations**

(personal check, credit card)

Middle Fork of the Salmon: 6 days @\$700/person, 5 days@\$550/person Salmon River Canyons: 5 days@\$550/person, 4 days@\$450/person Selway: 5 days@\$750/person

Final payment due 60 days prior to launch (by personal check).



## About Hughes River Expeditions

#### WHAT'S INCLUDED IN THE TRIP?

Meals from lunch the first day through lunch the last day. All utensils. Unlimited potable water, limited complimentary beverage supply, and plenty of ice. Hughes Crew does the cooking, clean up, camp set up and take-down.

Trip gear: tents, sleeping pads, freshly laundered sleeping bags and camp pillows, chairs, dining tables, camp shower, waterproof duffels, day bags, camera boxes, life jackets, Farmer John wetsuits (spring and high water), helmets for paddle teams and inflatable kayaks.

**EXPERIENCE:** Experience counts, and we have plenty. 2019 is the 43rd year Jerry and Carole have owned and operated Hughes River Expeditions, Inc. as a family business. 2019 is the 53rd year Jerry has worked as a professional river guide. Go to "History" www.hughesriver.com.

**REFERENCES:** National Geographic Society (5 trips), The Nature Conservancy (5 trips), Sir Edmund Hillary (3 trips), Edsel Ford, Frank Wells, Charles Knight, Peter Ueberroth, Jon Lovelace, Bob Kirby, Jim Rothenberg, Kevin Clifford, Tim Armour, Tim Kilgallon, Jim and Heather Murren, Robert Johnson, Grant Cambridge, Joyce Gordon. See a more complete list at "About Hughes" www.hughesriver.com.

**PERMITS:** This institution is operated under special use permits from Salmon-Challis National Forest, Bitterroot National Forest, and Cottonwood Field Office, BLM.

CANCELLATIONS: Should you have to cancel your trip, deposits and final payments are non-refundable, unless we can replace your reservations. If we replace your canceled space(s) a \$200/person cancellation fee is charged. Alternate guests you provide are welcome with no cancellation fee. We cannot insure your investment in river trip reservations, and recommend the purchase of trip cancellation and interruption insurance.

**USDA/FS POLICY:** In accordance with Federal Law and US Department of Agriculture policy, this institution is prohibited from discriminating on the basis of race, color, national origin, sex, age, or disability.

To file a complaint of discrimination, write USDA, Director, Office of Civil Rights, Room 326-W, Whitten Building, 1400 Independence Avenue SW, Washington, DC 20250-9410 or call (202)-720-5964 (voice and TDD). USDA is an equal opportunity service provider and employer.

The U.S. Department of Agriculture (USDA) prohibits discrimination in all its programs and activities on the basis of race, color, national origin, age, disability, and where applicable, sex, marital status, familial status, parental status, religion, sexual orientation, genetic information,

political beliefs, reprisal, or because all or part of an individual's income is derived from any public assistance program.

WATER, WEATHER, WILD FIRE, LOG JAMS AND OTHER CONDITIONS: Extremely unfavorable water and weather conditions,

unfavorable water and weather conditions, insufficient bookings, and other conditions and events, can be cause for a trip cancellation.
HUGHES RIVER EXPEDITIONS, Inc. will not be held responsible for any cancellation, or for expenses incurred as a result of such cancellation. Hughes River Expeditions, Inc. has the right to make changes to "alternate rivers" when necessary due to high water, low water, forest fires, log jams, debris flows, and other events. When you book a trip with Hughes River Expeditions you agree to make such schedule changes when required by events beyond our control.

LIABILITY: HUGHES RIVER EXPEDITIONS, Inc. outfits and guides trips on whitewater rivers that run through remote backcountry areas far from standard medical facilities and services. While our safety record is excellent, river running in these areas presents inherent risks that we cannot eliminate or control. Injury or illness may require evacuation from a river trip to outside medical facilities. You as a potential river runner, must be willing to assume the inherent risks that are associated with river trips in remote canyons. You will be required to sign an "assumption of risk/ waiver" agreement" in order to join a trip with HUGHES RIVER EXPEDITIONS, Inc.

## Why go with Hughes?

- Hughes River Expeditions, Inc. is a small, owner/operator family business.
- Hughes Crew is a wonderful mix of personalities and backgrounds (Hughes Guides – www.hughesriver.com)
- Experience counts. 2019 is our 43rd season.
   (History www.hughesriver.com)
- Excellent equipment. Self-bailing oar rafts, paddle rafts, inflatable kayaks.
- Fabulous meals (River Menu www.hughesriver.com)

- Custom-designed supply rafts accompany Middle Fork and Salmon River Canyons trips carrying extra ice chests, the river camp, and duffels.
- All camping gear provided no rental fees.
   Tents, freshly laundered sleeping bags & pillows, deluxe sleeping pads, waterproof duffels & day bags, camera boxes, chairs, dining tables.
- Hughes Crew does the camp set-up, take-down, cooking, cleanup. Full service trips.
- Safety First on all Hughes River Expeditions trips.

